


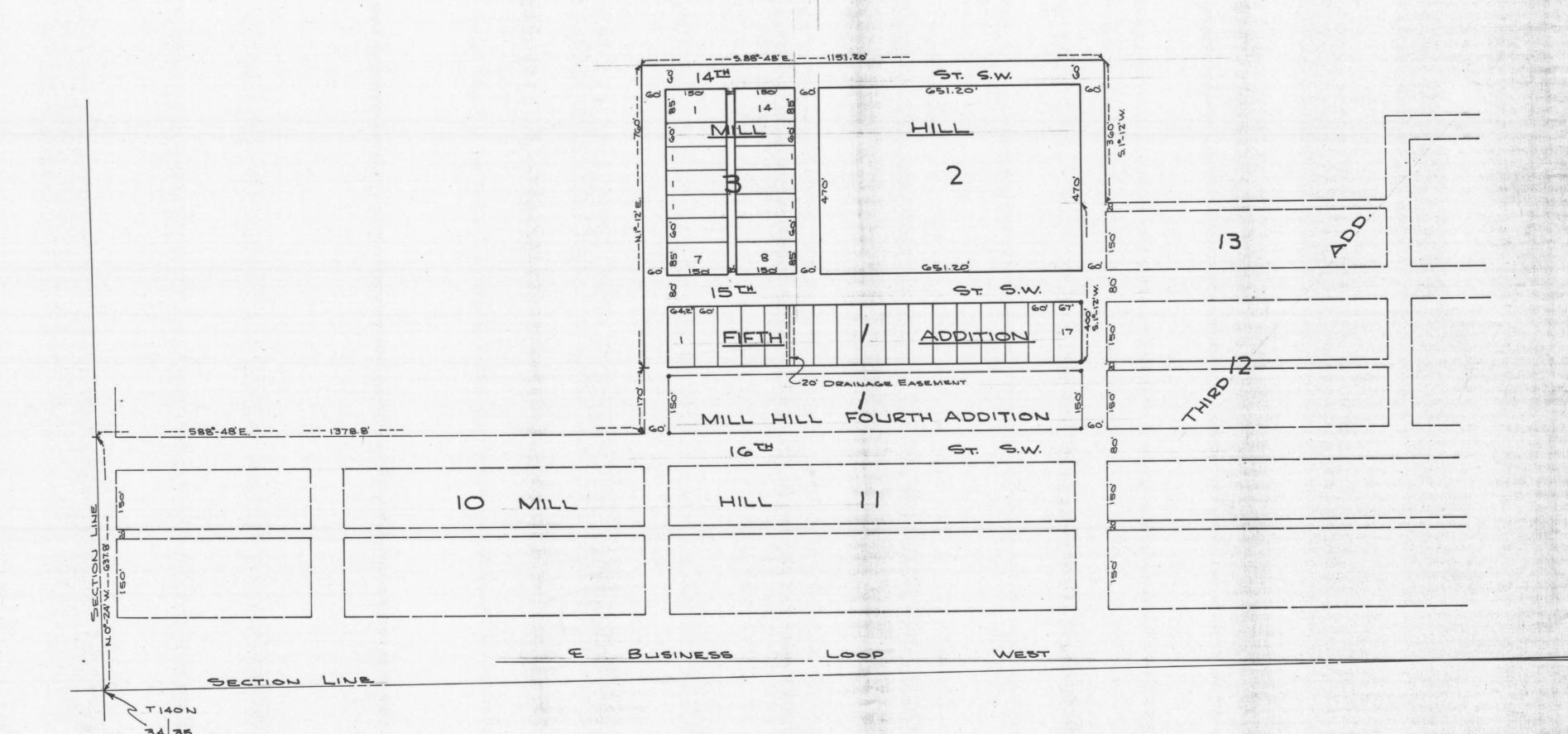



MILL HILL FIFTH ADDITION

TO THE CITY OF

JAMESTOWN, NORTH DAKOTA







T139N

119

DECLARATION OF PLAT

Plat of Mill Hill Fifth Addition to the City of Jamestown, North Dakota.

William and lone Rott as owners and proprietors of the land hereinafter described, together with Ross Milne, North Central Engineers, Registered Land Surveyor, in the State of North Dakota, hereby declare and make known that said owner and proprietor recently caused to be laid out, platted and surveyed, a plat of Mill Hill Fifth Addition to the City of Jamestown, North Dakota; and this plat thereof which is hereto attached was made by the said Ross Milne, in accordance with the statutes of the State of North Dakota and ordinances of the City of Jamestown, North Dakota, in such case, made and provided, a description of the situation and boundaries of said Mill Hill Fifth Addition being as follows:

That said plat is part of the Southwest One-Quarter of Section 35, TI40N, R64W, in Stutsman County, North Dakota, and is more particularly described as follows:

Commencing at the section corner common to Section 34 and 35, T140N, R64W and Sections 2 and 3, T139N, R64W; thence North 0° 24' West a distance of 637.8 feet to a point; thence South 88° 48' East a distance of 1378.80 feet to a point; thence North 1° 12' East a distance of 170.0 feet to the point of beginning; thence continuing North 1° 12' East a distance of 760.0 feet to a point; thence South 88° 48' East a distance of 1151.20 feet to a point; thence South 1° 12' West a distance of 360.0 feet to a point; thence South 1° 12' West a distance of 360.0 feet to a point; thence North 88° 48' West a distance of 60 feet to a point; thence South 10 12! West a distance of 400 feet to point; thence North 880 48' West a distance of 1091.20 feet to the point of beginning. Said tract of land contains 19.6 acres more or less.

That the foregoing is a true and accurate description of the situation and boundaries of said Mill Hill Fifth Addition.

All the streets and avenues and alleys and all lots are particularly described and set forth on the plat, with the names, widths, courses, boundaries and extent thereof, and the lots being numbered in progressive numbers. The figures representing the distances, length and breadth, denote feet or decimals thereof. All streets and alleys are dedicated to the City of Jamestown in trust for the public use.

And the said Ross Milne as surveyor aforesaid, further certifies that the plat of said Addition was made by him from an actual survey thereof and the same is, to his knowledge and belief, correct and true.

IN WITNESS WHEREOF said Proprietor and Owner, and said Ross Milne, Registered Land Surveyor, in the State of North Dakota, have executed this ___, A. D., 1964.

| | 11 | - |
|------|--------------|--------|
| Rv | 1/1/10m | · inte |
| оу _ | William Rott | |

Registered Land Surveyor North Central Engineers

STATE OF NORTH DAKOTA

COUNTY OF STUTSMAN

On this 13th day of A.D., 1964, before me, a Notary Public in and for said County and State, personally appeared William Rott known to me to be the person, who is described in and who joined in the execution of the foregoing instrument, and he acknowledged to me that he executed the same.

On this 13th day of July, A.D., 1964, before me, a Notary Public in and for said County and State, personally appeared lone Rott, known to me to be the person, who is described in and who joined in the execution of the foregoing instrument, and she acknowledged to me that she executed the same.

executed the same.

My Commission Expires: 9-1-1966

CERTIFICATE OF APPROVAL

CITY OF JAMESTOWN

STATE OF NORTH DAKOTA

By Resolution duly passed by the City Planning Commission of Jamestown, North Dakota on 15-4 day of July, the attached plat of Mill Hill Fifth Addition to the City of Jamestown, North Dakota, was duly approved and accepted.

Dated: 9/24/64

Attest: Res Brislen

By Resolution duly passed by the City Council of Jamestown, North Dakota on the 3 day of August, the attached plat of Mill Hill Fifth Addition to the City of Jamestown, North Dakota, was duly approved and accepted and the plat ordered filed in the office of the Register of Deeds of Stutsman County, copy of same to be filed in the office of the City Auditor and City Engineer. the attached plat of

Attest: Kesc Brilen /m Weatlest Donald Wenson City Engineer

7.

DICTABATION OF PLAT

CORMICTION OF PLAT OF MCGINNIS SECOND ADDITION TO THE CITY OF JAMESTOWN, NORTH DAKOTA

Be it known to all men present that the City Council of the City of Jamestown, having declared it by resolution to be necessary to correct the Plat of McGinnis' Second Addition to the City of Jamestown by correcting the description thereof to conform to the Plat of said McGinnis' Second Addition as the same is actually and physically laid out, that the City Engineer of the City of Jamestown has caused the attached corrected plat to be made in accordance with the statutes of the State of North Dakota and ordinances of the City of Jamestown, North Dakota, and in such case, made and provided, a discription of the situation and boundries of said corrected McGinnis' Second Addition being as follows:

That said plat is part of the Southeast One-quarter of Section 25, T140N, R64W, In Stutsman County, North Dakota, and is more

Beginning at the Monument at the S.W. corner of said Southeast One-quarter of Section 25, T140N, R64W, thence N 0° 11' W. a d1stance of 898.5) feet, thence Of 140 feet to the point of contact with a 3° 20' 32" curve, thence of 50.00 feet, thence of 251.53 feet, thence S 0° 00' W. a distance of 854.29 feet, thence N 89° 56' W. a distance of 1163.14 feet to the point of contact with a 3° 20' 32" curve, thence easterly along said curve a distance of 1163.14 feet to the point of contact with a 3° 56' W. a distance of 1163.14 feet to the point of contact with a 3° 56' W. a distance of 1163.14 feet to the point of contact with a 3° 56' W. a distance of 1163.14 feet to the point of contact with a 3° 56' W. a distance of 1163.14 feet to the point of contact with a 3° 56' W. a distance of 1163.14 feet to the point of contact with a 3° 56' W. a distance of 1163.14 feet to the point of contact with a 3° 56' W. a distance of 1163.14 feet to the point of contact with a 3° 56' W. a distance of 1163.14 feet to the point of contact with a 3° 56' W. a distance of 1163.14 feet to the point of contact with a 3° 56' W. a distance of 1163.14 feet to the point of contact with a 3° 56' W. a distance of 1163.14 feet to the point of contact with a 3° 56' W. a distance of 1163.14 feet to the point of contact with a 3° 56' W. a distance of 1163.14 feet to the point of contact with a 3° 56' W. a distance of 1163.14 feet to the point of contact with a 3° 50' W. a distance of 1163.14 feet to the point of contact with a 3° 50' W. a distance of 1163.14 feet to the point of contact with a 3° 50' W. a distance of 1163.14 feet to the point of contact with a 3° 50' W. a distance of 1163.14 feet to the point of contact with a 3° 50' W. a distance of 1163.14 feet to the point of contact with a 3° 50' W. a distance of 1163.14 feet to the point of contact with a 3° 50' W. a distance of 1163.14 feet to the point of contact with a 3° 50' W. a distance of 1163.14 feet to the point of contact with a 3° 50' W. a distance of 1163.14 feet to the point of co

That the foregoing is a true and accurate description of the situation and boundaries of said corrected McGinnis' Second

All the streets and avenues are particularly described and set forth on the plat, with the names, widths, courses, boundaries and extent thereof. The figures representing the distances, length, and breadth, are denoted in feet and decimals thereof.

And that Donald Wenaas, a registered Land Surveyor and Professional Engineer, as City Engineer for the City of Jamestown, N. Dak further certifies that the corrected plat of McGinnis' Second Addition was made by him from an actual survey thereof and the

IN WITHRESO THEREOF sold City Engineer, Donald Wonaas, Registered Land Surveyor and Professional Engineer, in the City of Jamestown, State of North Dakota, have executed this insturment this ME day of Sept. , AD. 1964.

Donald Wenaas City Engineer City of Jamestown State of North Dakota

STATE OF NORTH DAKOTA

SS.

COUNTY OF STUTSMAN

On this 4 day of Seft, A.D. 1964 before me, a Notary Public in and for said County and State, personally appeared Donald Wenaas, known to me to be the person who is described in and who executed the foregoing instrument, and he.

CITY OF JAMESTOWN

CERTIFICATE OF APPROVAL

STATE OF NORTH DAKOTA

By Resolution duly passed by the City Planning Commission of Jamestown, North Dakota on 19th day of Avg., the attached plat of Corrected Plat of McGinnis' Second Addition to the City of Jamestown, North Dakota was duly approved

Dated: 9/11/64

Attached plat of Corrected Flat of McGinnis' Second Addition to the City of Jamestown, North Dakota was duly approved and the plat ordered filed in the office of the Register of Deeds of Stutsman County, copy of same to be

Dated: 9/15/64

Wm Westley