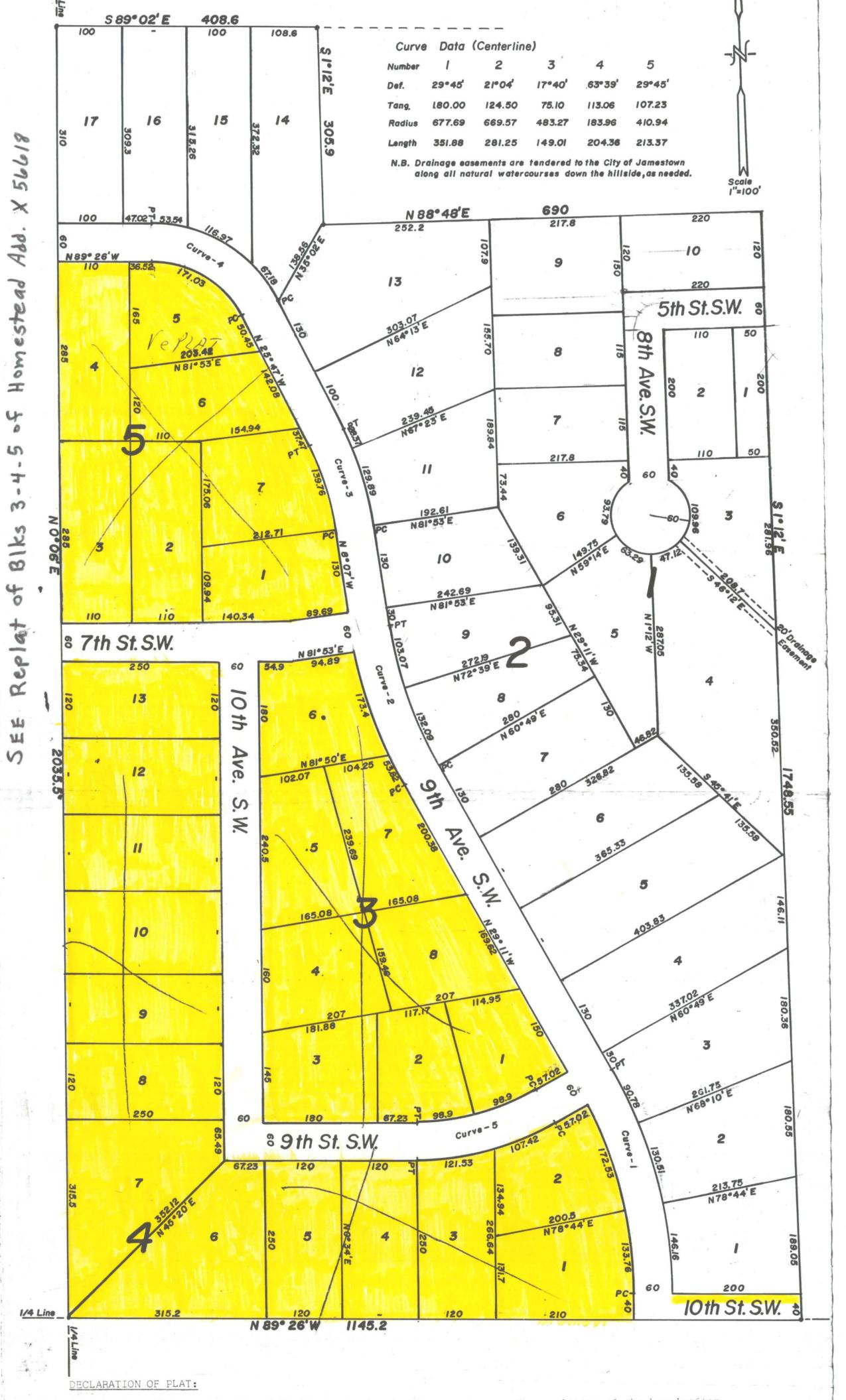
HOMESTEAD,

A REPLAT of BLOCKS 21,22,23,24,25,28,29,30,31,32,&33, KLAUS & HAGER'S PARK ADDITION to the City of Jamestown, N. Dak. Part N.E. I/4, Sec. 35, T140 N, R64W, Stutsman County, North Dakota fire



We, Christ Schlaht and Pauline Schlaht, husband and wife, as owners and proprietors of the hereinafter described tract of land, together with Ponderosa Properties, Inc., A North Dakota corporation whose principle place of business is Jamestown, North Dakota, as holders of a contract for deed for the hereinafter described tract of land, do hereby declare and make known that they did recently cauce to be surveyed, and platted and laid out a plat of HOMESTEAD, a Replat of Blocks 21,22,23,24,25,28,29,30,31, 32, and 33, Klaus and Hager's Park Addition to the City of Jamestown, North Dakota, as shown on the attached plat, and do agree to said plat, and do further herreby dedicate forever all Streets, Avenues and alleys within said plat as shown to the City of Jamestown, North Dakota, in trust for the use of the public.

auline Schlaht

COUNTY OF STUTSMAN) STATE OF NORTH DAKOTA) SS.

Before me, a Notary Public, in and for said County and State personally appeared Christ Schlaht and Pauline Schlaht, hubband and wife, and Kenneth P. Zimnwy and Doris Hill, known to me to be the persons who joined in the execution of the foregoing instrument, and they acknowledged to me that they executed the same.


Doris

Dated:

utsman County North Dakkota pires______

Sec.-Treas., Ponderosa Properties, Inc.

roperties, Inc.



70

HOMESTEAD,

A Replat of Blocks 21,22,23,24,25,28,29,30,31,32,& 33, Klaus and Hager's Park Addition to the City of Jamestown, North Dakota Page #2

SUURVEYORS CERTIFICATE:

I, Donald Wenaas, a Registered Professional Engineer and Land Surveyor in the State of North Dakota, and as suurveyor of the attached plat of HOMESTEAD, A Replat of Blocks 21,22,23,24,25,28,29,30,31,32,&33 of Klaus and Hager's Park Addition to the City of Jamestown, North Dakota do declare and make known that said Replat is in the N.E.4 of Section 35, T140N, R64W, in Stutsman County, North Dakota, and is more particularly described as follows:

described as follows: Beginning at the center of said Section 35, T140N, R64W, hence N 0° 06' E along the N-S ¼ line of said Section 35 for a distance of 2035.5 feet, hence S 89° 02' E for a distance of 408.6 feet to what was formerly what formerly was the centerline of 5the St. S.W., hence N 88° 48' E along said centerline for a distance of 305.9 feet to of 690 feet to the West boundary of Hunt and Wolf Addition to the City of Jamestown, North Dakota, hence S 1° 12' E along said West boundary for a distance of 1748.55 feet to the E-W ¼ line of said Section 35, hence N 89° 26' W along said E-W ¼ line for a distance of 1145.2 feet to the point of beginning hence N 89° 26' W along said E-W ½ line for a distance of 1145.2 feet to the point of beginning. Said tract contains 47.7 acres, more or less, and is shown on the attached plat

I further certify that this plat of HOMESTEAD, a Replat of Blocks 21,22,23,24,25,28,29,30,31,32,& 33 of Klaus and Hager's Park Addition to the City of Jamestown, North Dakota was made by me from an actual survey thereof and that it is correct and true to the best of my knowledge. The figures representing distances, lengths and breadths denote feet and decimal fractions thereof. At the time of surveying and laying out of said Replat, the proprietors caused to be planted good and sufficient monuments conforming to the Statutes of the State of North Dakota and the Ordinances of the Citty of North Dakota, covering the same,

Datted: 8 Sept 1976

Wenaar

Donald Wenaas, Registered Professional Engineer and Land Surveyor, N. Dak. #626

CERTIFICATTES OF APPROVAL:

I have examined the attached Plat of HOMESTEAD, a Replatt of Blocks 21,22,23,24,25,28,29,30,31,32,& 33 of Klaus and Hager's Park Addition to the City of Jamestown, North Dakota, and hereby give my approval.

Dated:

SS.

CITY OF JAMESTOWN STATE OF NORTH DAKOTA)


By Resolution duly passed by the City Planning Commission on the 14th day of July, A.D. 1976, the attached plat of HOMESTEAD, a Replat of Blocks 21.22.23.24.25,28,29,30,31,32, & 33 of Klaus' and Hager's Parkk Addition to the City of Jamestown, North Dakota was duly approved and accepted.

Dated:

CITY OF JAMESTOWN SS. STATE OF NORTH DAKOTA)

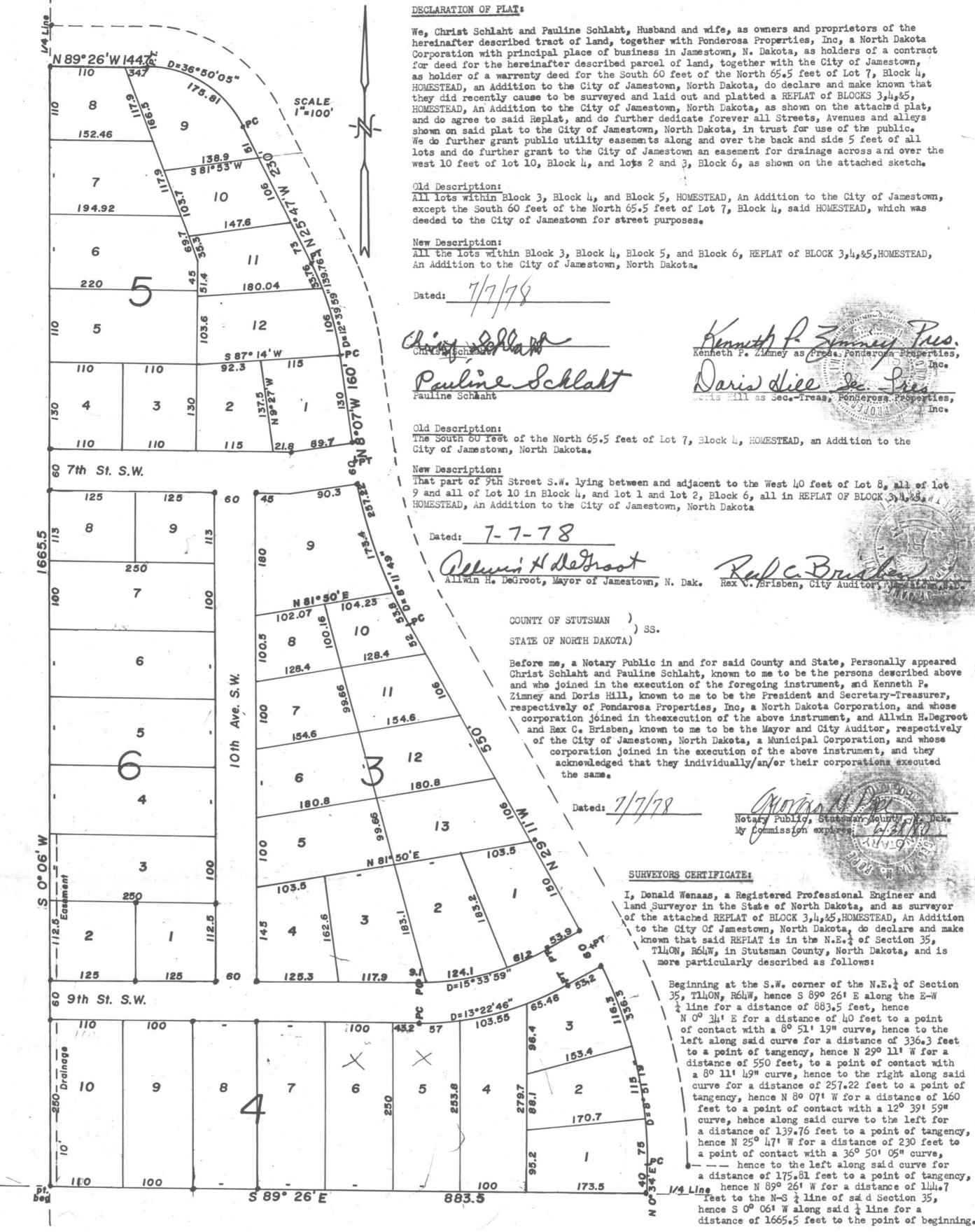
By Resolution duly passed by the City Council of Jamestown, North Dakota on the 2nd day of August, A.D.1976 the attached plat of HOMESTEAD, a Replat of Blocks 21,22,23,24,25,28,29,30,31,32,&&33 of Klaus and Hager's Parkk Addition to the City of Jamestown, North Dakota was duly approved and accepted and the plat thereof ordered filed in the office of the Registerer of Deed of Stutsman County, North Dakota, and a copy of the same to be filed in the Office of the City Auditor and in the Office of the City Engineer. Further, all former Streets, avenues, alleys, Lots and Blocks within the boundaries of said Replat were ordered vacated.

Dated:



REPLAT OF BLOCKS 3,4,85 HOMESTEAD,

An ADDITION to the City of Jamestown, N. Dak. Part N.E. 1/4, Sec. 35, TI4ON, R64W, Stutsman County, North Dakota.



I further certify that this plat of REPLAT of BLOCK S 3, B,& 5, HOMESTEAD, An Addition to the City of Jamestown, Morth Dakota was made by me from an actual survey thereof, and the same is correct and true to the best of my knowledge. The figures representing lengths, breadths, and distances denote feet and decimal fractions thereof. At the time of surveying and laying out the proprietors caused to be planted good and sufficient monuments conforming to the Statutes of the State of North Dakota and the Ordinanges of the City of Jamestown, covering the same, as shown on the attached plate

78 11 Dated:

engas

Donald Wenaas, Registered Professional Engineer and Land surveyor, N. Dak. #626

CERTIFICATES OF APPROVAL:

CITY OF JAMESTOWN SS STATE OF NORTH DAKOTA)

I have examined the attached REPLAT OF BLOCKS 3,4,85, HOMESTEAD, An Addition to the City of Jamestown, North Dakota, and hereby give my approval.

7-11-78

Waide D. Kritsky, City Engineer, Jonestown, North Dakota

By resolution duly passed by the City Planning Commission of Jamestewn on the 10th Day of May, A.D. 1978, the attached REPLAT of BLOCKS 3,4,85, HOMESTEAD an Addition to the City of Jamestown, North Dakota, was approved and recommended to the City Council.

Dated:

President, City Planning Commission


11

Approved and ordered filed by resolution of the City Council of Jamestown, North Dakota at its regular meeting on 5 June, 1978 A.D.

DeGroot, Mayor, City of Jamestown, North Dakota

Auditor of the City of Jamestown, North Dakota, I hereby attest to the above approvals.

City Auditor, Jamestown, North Dakota C. Brisben,



940 andi casa Priopie Tim

