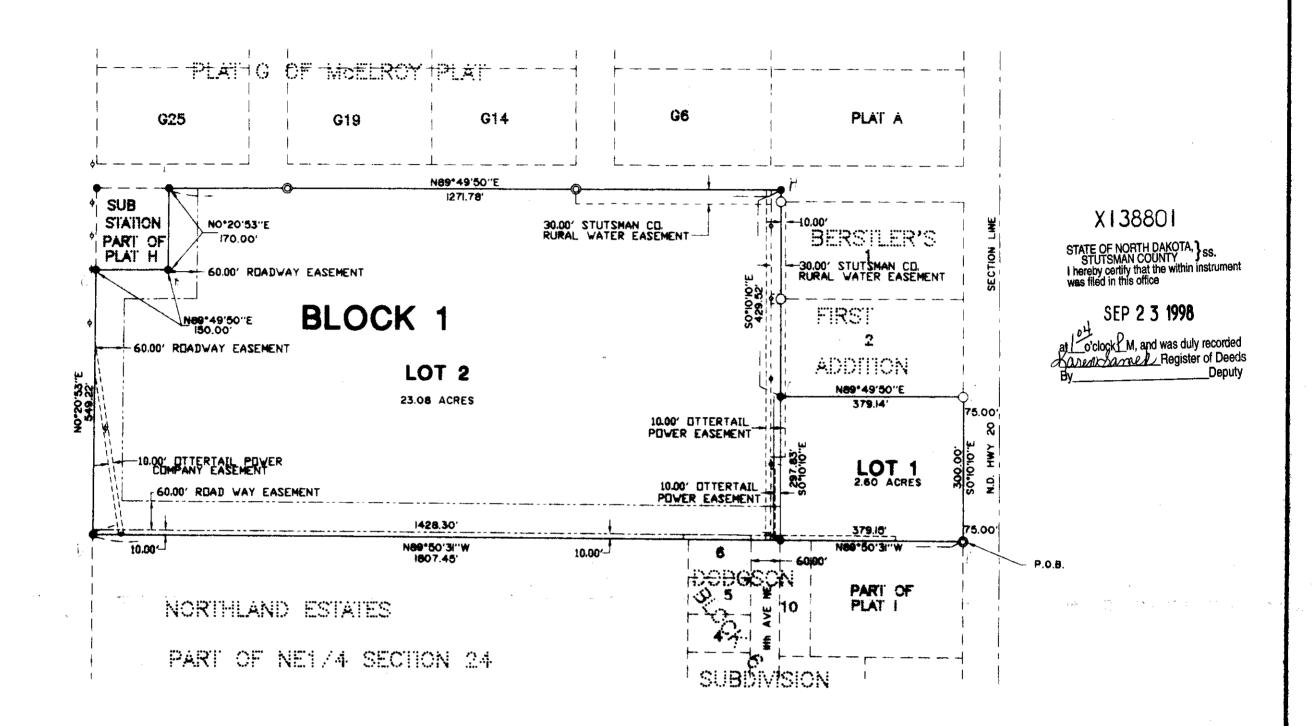
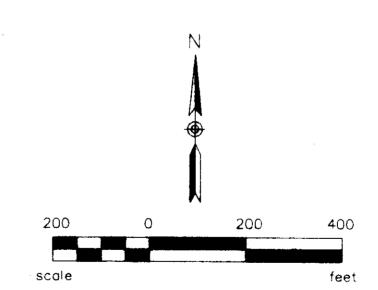
# BERSTLER'S SECOND ADDITION

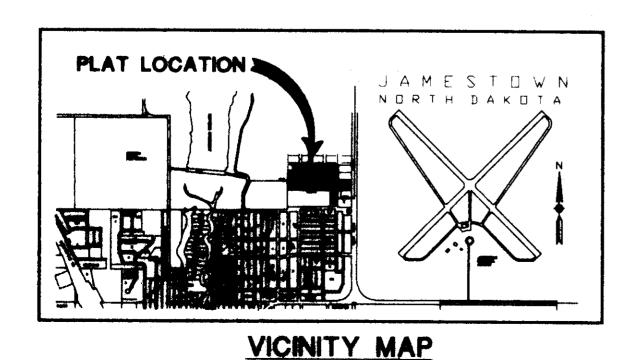
Page | of 3

A REPLAT OF

A PORTION OF PLAT H, McELROY PLAT WITHIN NE1/4, SECTION 24, T140N, R64W STUTSMAN COUNTY, NORTH DAKOTA







# <u>LEGEND</u> — PROPERTY BOUNDARY

• SET No. 5 REBAR WITH

1 1/4" PLASTIC CAP

- O EXISTING No. 5 REBAR WITH 1 1/2" ALUMINUM CAP
- EXISTING IRON PIPE MONUMENT
- --- 30.00' STUTSMAN CD. RURAL WATER EASEMENT
- ---- 10.00' OTTERTAIL POWER EASEMENT
- ---- 60.00' ROADWAY EASEMENT
  - + POWER POLE



BERSTLER'S SECOND ADDITION A REPLAT OF A PORTION OF PLAT H McELROY PLAT WITHIN THE NORTHEAST QUARTER SECTION 24 TOWNSHIP 140 NORTH RANGE 64 WEST STUTSMAN COUNTY, NORTH DAKOTA

The parties set forth hereon as owner's and proprietors of the land hereinafter described together with Leroy H. Kautz, interstate Engineering Inc., a Registered Land Surveyor in the state at North Dakota; hereby declare and make known that said owners and proprietors recently caused to be replatted a portion of plat H. McElroy Plat, Stutsman County North Dakota, hereinafter known as Berstler's Second Addition". The replat thereof which is hereby attached was made by said LeRoy H. Kautz, in accordance with the statutes of the State of North Dakota and ordinances of the City of Jamestown and Bloom Township, North Dakota in such case made and provided a description of the situation and boundaries of said plat being as follows:

> DESCRIPTION OF REPLATED AREA FOR BERSTLER'S SECOND ADDITION IN STUTSMAN COUNTY, NORTH DAKOTA

A portion of Plat H, McElroy Plat within the northeast quarter (NEI/4) of Section 24, Township I40 North, Range 64 West of the Fifth Principle Meridian, Stutsman County, North Dakota, being more particularly described as follows:

Beginning at the southeast corner Plat H, McElroy Plat; thence N89°50'31"W, along the south line of said Plat H, 1,807.45 feet to the southwest corner of said Plat H; thence N0°20'53"E along the west line of said Plat H, 549.22 Feet; thence N89°49'50"E, 150.00 feet; thence N0°20'53"E, 170.00 feet to a point on the north line of said Plat H; thence N89°49'50"E along the north line of said Plat H. 1,271.78 feet; thence SO\*10'10"E, 429.52 feet to the southwest corner of Lat 2, Black I, Berstler's First Addition; thence N89\*49'50"E, along said south line of said Lot 2, Black I, Berstler's First Addition, 379.14 feet to the southeast corner of said Lot 2, Block I, Berstler's First Addition; thence SO\*10'10"E along the east line of Plat H, 300.00 feet plus or minus to the point of beginning.

Said replat contains 25.68 acres more or less.

Bearings for the above description were deflected from the GLO bearing of \$89°54′E along the north line of said Section 24, TI40N, R64W.

The tract of land is particularly described and set forth on the plat with the names, width, courses, boundaries and extent thereof. These figures representing the distances, length, and breadth denote feet and decimals thereof. The easements are as shown on the plat,

### PLAT DESCRIPTION

Lots I and 2, Block I of Berstler's Second Addition, a replat of a portion of Plat H, McElroy Plat, Stutsman County, North Dakota

PROPRIETOR'S CERTIFICATE					
Doris H. Berstler, being the owner and proprietor of the Meridian in Stutsman County, North Dakota have caused have bestler.  Doris H. Berstler					
State of North Dakota )  IS.S.  County of Stutsman )  On this Light day of August 1998, A.D. before meand foregoing Proprietor's Certificate and acknowledged		erstler, known to me to be the same p	person described herein and who e	executed the within	
Notary Public State of North Dakota My Commission Expires Oxfaber 38th 1998	BRENT V. JONGEWARD  Notary Public STATE OF NORTH DAKOT:  htty Commission Expires OCT 28, 1962				

## SURVEYOR'S CERTIFICATE

I, LeRoy H. Kautz, interstate Engineering, Inc., Jamestown, North Dakota, a Registered Land Surveyor in the State of North Dakota, do hereby certify that this plat is a true and correct representation of the surveyed plat of "Berstler's Second Addition" in Stutsman County, North Dakota as surveyed and platted by me or under my direct supervision and that all distinces are corrected to the best of my knowledge and belief, the monuments are in place as shown on the plat and the outside boundary lines are correctly designated as shown on the plat in accordance with the statutes of the

State of North Dakota and the ordinances of the City of Jamestown and the Township of Bloom, North Dakota and such case made and provided. In witness whereof I have hereunto set my hand this 2/57 day of July 1998, A.D. LeRoy H. Kautz, Registered Land Surveyor Registration No. 1177 Interstate Engineering, Inc., Jamestown, ND 58401

State of North Dakota )

My Commission Expires 5-220

County of Stutsman

\_\_\_, 1998, before me, a Notary Public in said County and State, personally appeared LeRoy H. Kautz, known to me to be the same person described herein and who executed the within and foregoing instrument and he acknowledged to me that he executed the same

State of North Dakota

Was the English of the Mercy Discourse of the Makesta. indy Donather in a apinos May 22, 2002 STATE OF NORTH DAKOYA NOTARY PUBLIC SEAL

### CERTIFICATE OF APROVAL

City of Jamestown )	
JS.S. State of North Dakota	
By a resolution duly passed by the City Planning and Zoning Commission of Jamestown, North Dakota on the <b>24</b> in Stutsman County, North Dakota was duly approved and accepted.	THE day of AuGust , 1998, A.D. the attached plat of "Berstler's Second Addition"
Date: SEPTEMBER 15,1998	. 1
man R Wath	Porta IM Hond
Date: SEPTEMBEZ 15,1998  Attest: Secretary - Planning and Zoning Commission  James R. Weight	Chairman Planning and Zoning Complission Richard M. Stoudt, Jr.
CERTIFICATE OF APR	POVAL
t have examined the attached plat of "Berstler's Second Addition", in Stutsman County, North Dakota and hereby	give my approval.
Date: 09/17/98	Waide Kritsky, City Engineer Jamestawn, North Dakata
City of Jamestown )	
)S.S. State of North Dakota )	
By resolution duly passed by the City Council of Jamestown, North Dakota on the garage day of Stromber, 19 Dakota was duly approved and accepted and the plat thereof ordered filed and Office of the Register of Deed Auditor and the Office of the City Engineer.	98, A.D., the attached plat of "Berstler's Second Addition", in Stutsman County, North s of Stutsman County, and a copy of same to be filed in the Office of the City
Dated: 9-17-98	,
Attest: City Abditor - Jeff Fuchs	Mayor - Charles Kourajian
City Additor - Jeff Fuchs	Mayor – Charles Kourajián